Presented by Stan Horzepa Wolcott Historical Society January 5, 2012

WOLCOTT: HISTORICALLY IN POSTCARDS

History of Postcards

Pioneer Era (1870-1898)



Private Mailing Card Era (1898-1901)

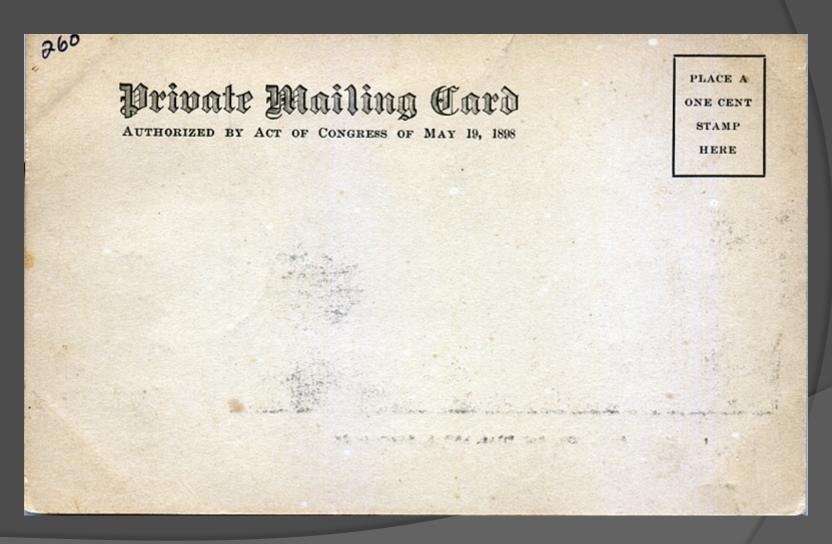


This is the best place to get ice cream at Savin Rock.

Don't miss it when you are down.

ICE CREAM PAVILLION, RAILROAD GROVE, SAVIN ROCK

Private Mailing Card Era (1898-1901)



Real Photo (1900-present)



Undivided Back Era (1901-1907)



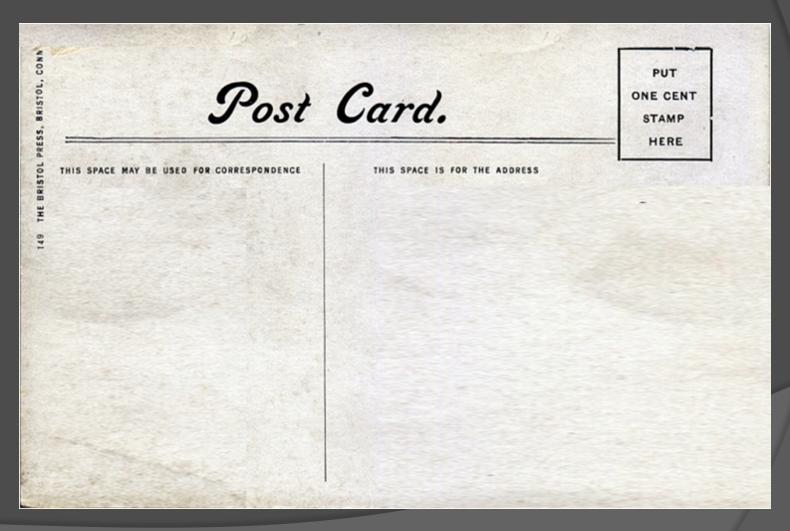
Undivided Back Era (1901-1907)



Divided Back Era (1907-1915)



Divided Back Era (1907-1915)



White Border (1916-1930)



Linen Card Era (1930-1945)



Photochrome Era (1939-present)




Wolcott: Historically in Postcards

Geography

A Mountain View near Wolcott Conn.


(Real Photo, Date Unknown)



Roaring Brook, "Southington," "Feeder to New Britain Reservoir" (Photochrome, 1939-present)




Southington Mountain (from Southington Country Club) (Photochrome, 1939-present)




View from "Waterbury Mountain" on the Green Line


(Real Photo, circa 1913-1927)



Hitchcock Lake, "Waterbury" (Divided Back, 1907-1914)



Lovers Retreat, Hitchcock Lake, "Waterbury" (Linen, Postmarked 1940)




Hitchcock Lake, Wolcott (Divided Back, Postmarked 1953)



Religion

Congregational Church

(Real Photo, Dated 1908)




Center School & Congregational Church

(Real Photo, Postmarked 1908)




Congregational Church

(Real Photo, 1900-present)



Beecher Memorial Parish House & Congregational Church (Divided Back, 1907-1914)



St. Pius X Church


(Photochrome, 1939-present)



Education


Center School

(Real Photo, Postmarked 1906)



Old Stone Schoolhouse

(Divided Back, Postmarked 1999)



Transportation


"Bridge on road to Waterbury"

(Real Photo, Dated 1908)



"Wilds of Wolcott"

(Real Photo, 1900-present)



Center Street

(Real Photo, Postmarked 1906)



Meriden-Waterbury Turnpike Top of Southington Mountain

(Divided Back, circa 1925)



"Southington Mountain Road," "Waterbury"

(Divided Back - White Border, circa 1930)




"Waterbury Mountain" Road, "Steepest in Conn." (Divided Back, circa 1940)



"Southington Mountain" Road, "Steepest in Conn." (Divided Back, circa 1940)



Green Line Trestle over Meriden-Waterbury
Turnpike at the top of "Waterbury" Mountain
(Real Photo, circa 1913-1927)



Top of Southington Mountain on the Green Line (Real Photo, 1920)



Runaway Trolley on Southington Mountain (Real Photo, 1921)



Accommodations

Dew Drop Inn, Hitchcock Lake, Wolcott (Divided Back, Postmarked 1920)




Iceland, Lake Hitchcock Route 14, Wolcott (Photochrome, circa 1940)



Putt Meadow Motor Court Meriden Road, Waterbury (Divided Back, Postmarked 1952)



Putt Meadow Motor Court Meriden Road, Waterbury (Divided Back, Postmarked 1956)




Putt Meadow Motor Court Meriden Road, Waterbury

"camp site of Gen. Israel Putnam's Revolutionary Army" (Photochrome, circa 1955)



Wolcott Court Motel


(Photochrome, circa 1960)



Dining


Keg Room, Long Acre Inn

(Photochrome 1939-present)



Long Acre Inn


(Photochrome 1939-present)



Recreation


Scovill Recreation Area

(Photochrome circa 1960)




Famous People

Seth Thomas Watch & Marine Shop Thomaston (Divided Back, 1907-1914)



Oliver Wolcott House (1753) Litchfield (Photochrome 1939-present)



That's all, Folks!

